WESTWOOD NEIGHBORHOOD



\$



BY: WALEED ALZAMIL

NOV. 2009

Contents Dage

	Introduction	3
2	Cincinnati Site Map	4
3	Westwood Site Map	: 5
4	Land Use Map	7
5	Ownership Site Map	8
6	Zoning Map	9
7	Density Map	10
8	Definition of the Problems	11
9	Problems Analysis	12
10	Development Plan	14
11	Conclusion	15



Introduction

rehistory

he largest residential neighborhood in Cincinnati. Neighborhood intersects with major roads such as Harrison Ave, Westwood northem Blvd, Glenway Ave and Werk Rd. Also near the city of Cheviot. The neighborhood contains many facilities such as markets, restaurants, and parks Westwood neighborhood is located on the outskirts of the city of Cincinnati. Traces of human occupation dating from 14,000 B.C. Conjectured human presence as early as 50,000 years ago.

estwood was incorporated on 14 September 1868, but it is now part of City of Cincinnati. Westwood was originally estab-

lished as a desirable residential neighborhood, included as part of the expansion to Cincinnati's growing inner-city population. Many of Cincinnati's wealthy industrialists built their homes in Westwood, including Procter & Gamble founder James Gamble





Source:en.wikipedia.org/wiki/Westwood,_Ohio

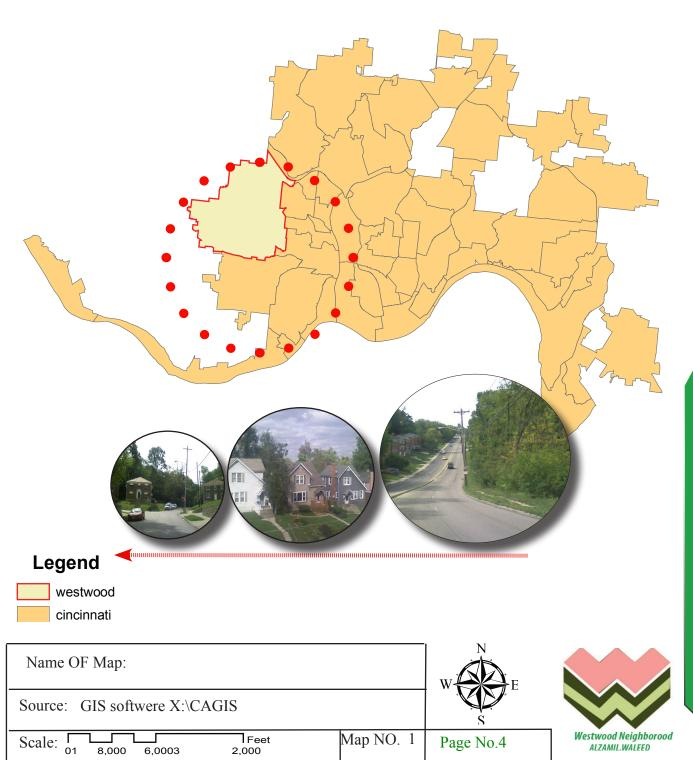
Westwood Neighborhood in Cincinnati ALZAMIL, WALEED





Cincinnati Site Map

Westwood neighborhood is located in the northwestern cincinnati Ohaio (see Map No.1)



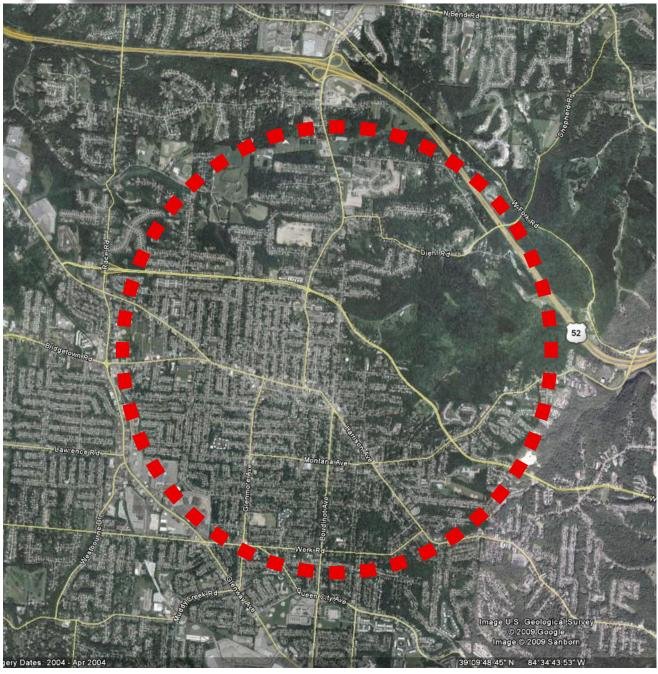


Source: GIS softwere X:\CAGIS Map NO.2 Scale: 1 ench=2,963 feet





Westwood Aerial Map



Name OF Map: Westwood Aerial map

Source: Google earth

Scale: From google earth Map NO. 3









Legend

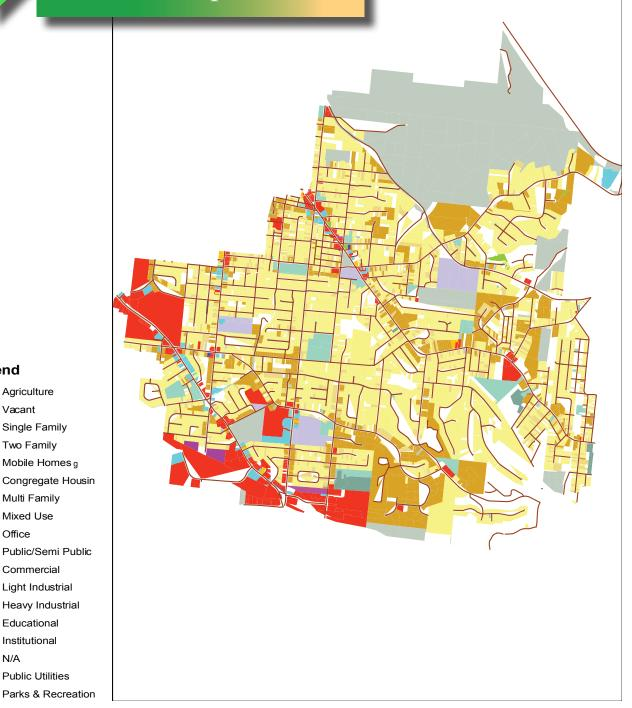
Agriculture Vacant Single Family Two Family Mobile Homes g

Multi Family Mixed Use Office

Public/Semi Public Commercial Light Industrial Heavy Industrial Educational Institutional N/A

Public Utilities

Land Use Map



Name OF Map: Land use map Source: GIS softwere X:\CAGIS

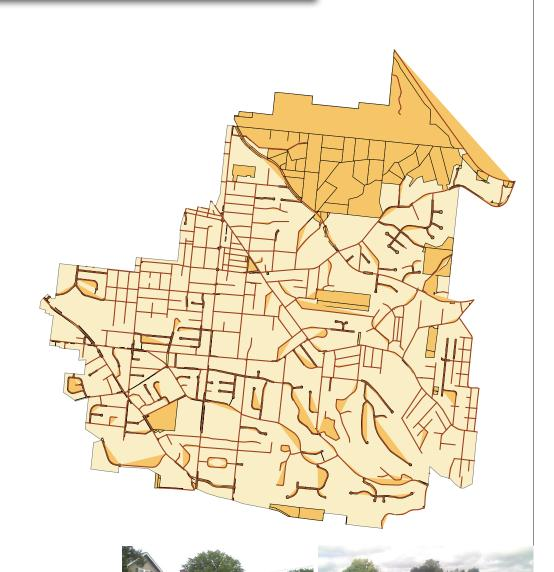
Scale: 1 ench=2,963 feet Map NO.4







Ownership Site Map



Legend

newstreet

Land belong for GOV.




Source: GIS softwere X:\CAGIS

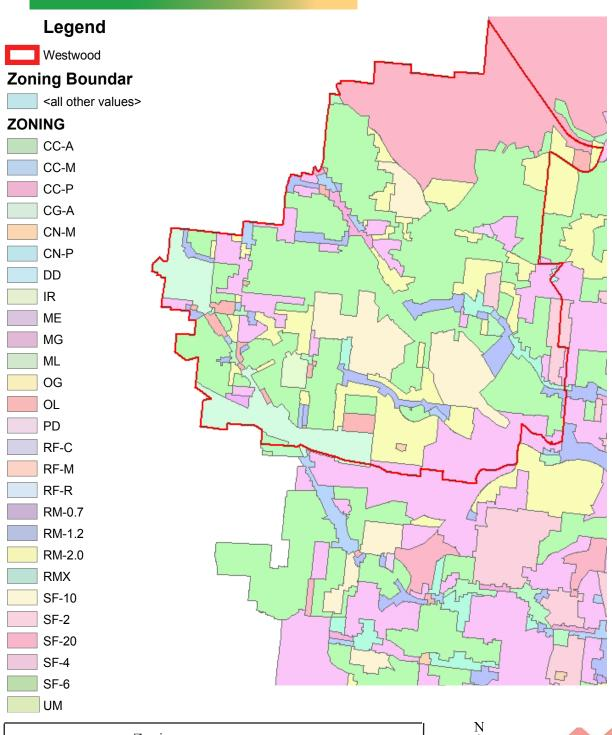
Scale: 1 ench=2,963 feet Map NO.5





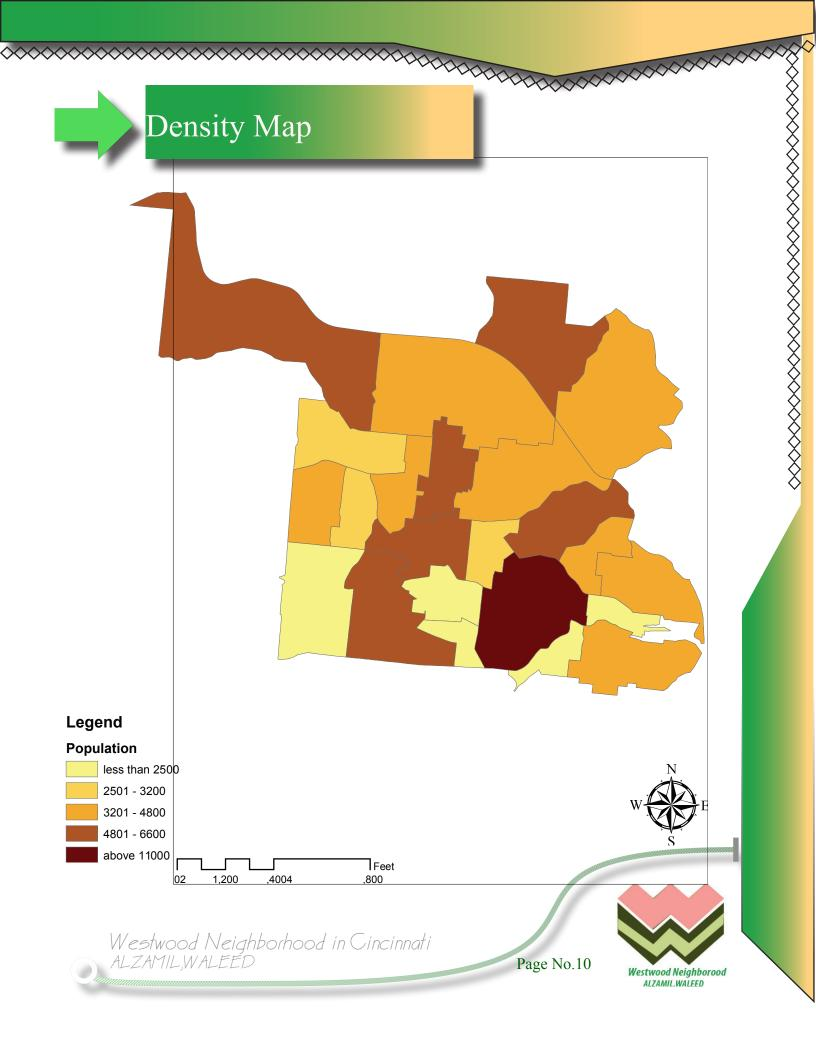


Zoning Map



Name OF Map: Zoning map Source: GIS softwere X:\CAGIS Map NO. 6 Scale: 1 ench=2,963 feet







Definition of the Problems

his neighborhood contains many of the problems that I have already written about in the first assignment. We can divide the problems in the neighborhood into two parts. There are some planning problems needs deep solutions, require detailed, and accurate studies. These problems need intervention from the Department of the city, such as:

- 1. The problems of parking and transportation
- 2. Inadequate services and activities
- 3. Difficulty accessibility to business or residential uses because of overlapping and random routes.

here are some planning problems that we can deal with through the improvement and

cosmetics such as:

- 1. Some houses in the neighborhood old.
- 2. Lack of lights around the pedestrian paths.
- 3. Non-paved some pedestrian paths in proportion with the disabled and children.
- 4. The lack of small playgrounds for children in the front yard.
- 5. Steep slope at the front of buildings to make them dangerous to children.















Problems Analysis



Legend



Improve the interfaces

Improve the front yard

The development of pavement

Improve the street

Pathways to parking

development of pedestrian paths

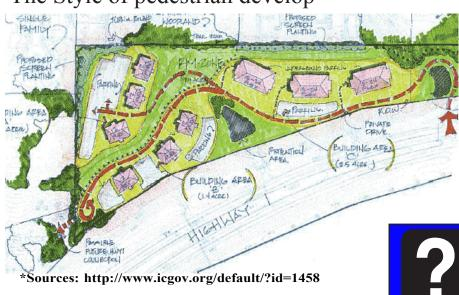
Westwood Neighborhood in Cincinnati ALZAMIL,WALEED





Ideas for development

The Style of pedestrian develop





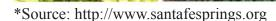








*Source: http://www.applewoodpointe.com










Development Plan

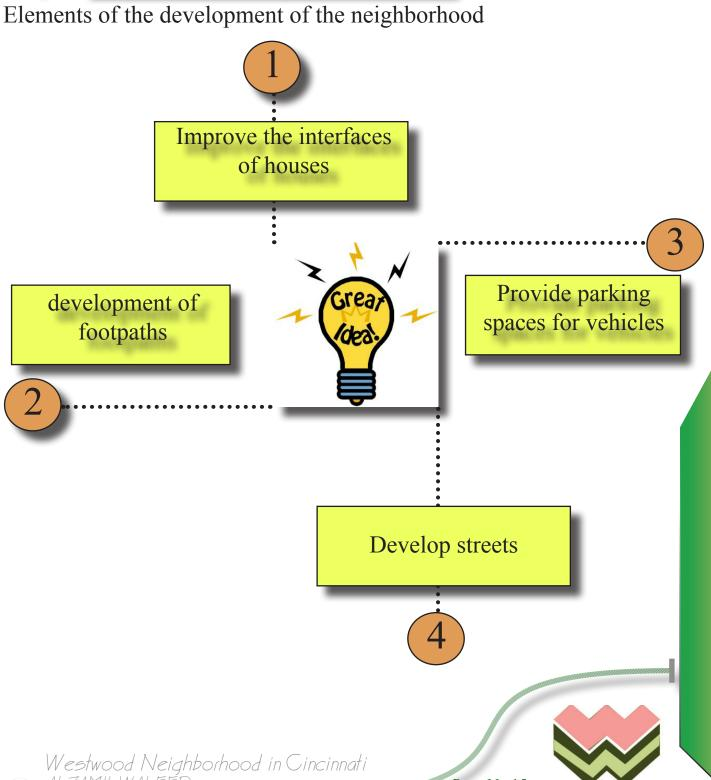
The proposed development







Conclusion



ALZAMIL WALEED

